
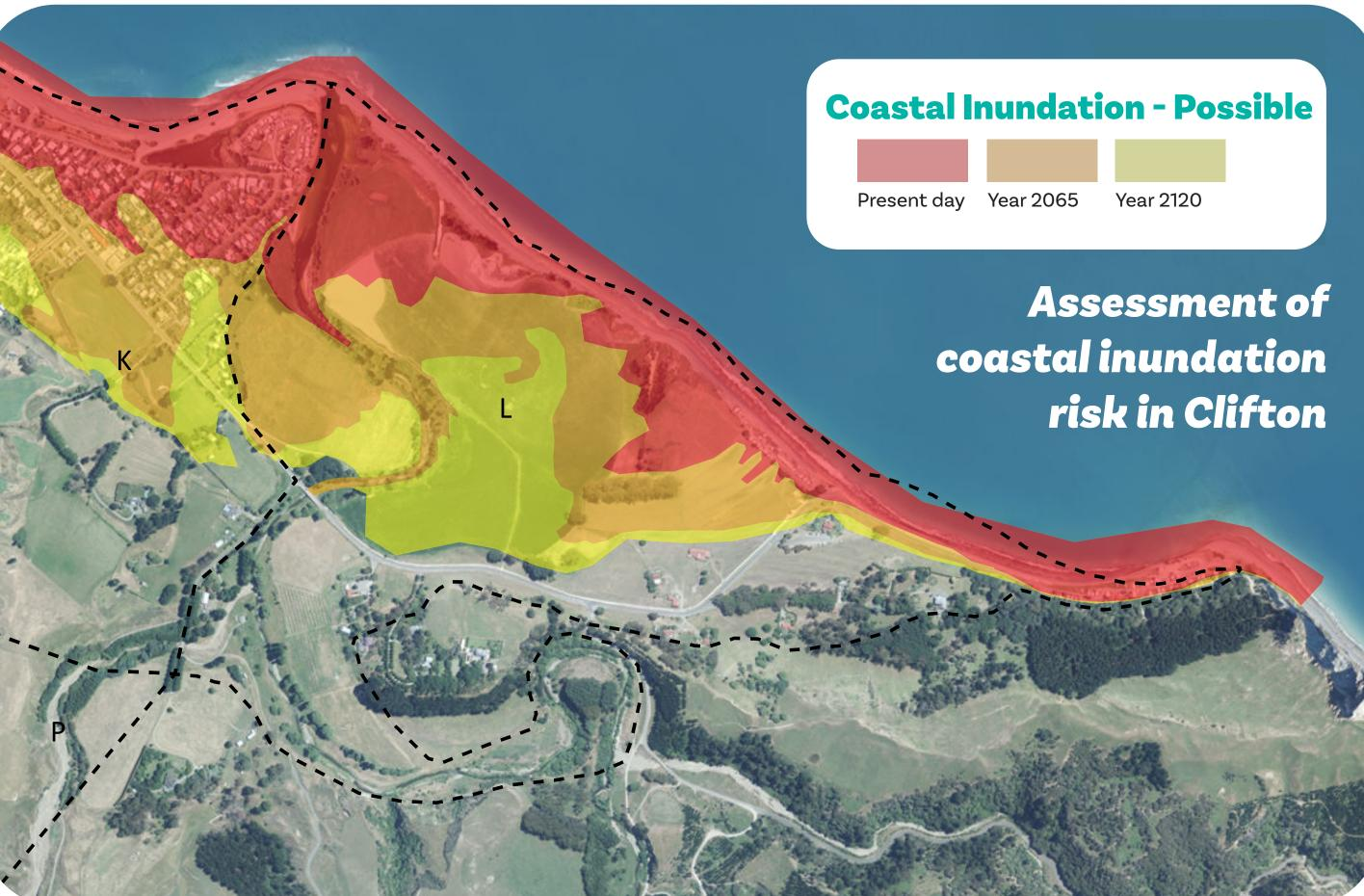
# 

# UnitL

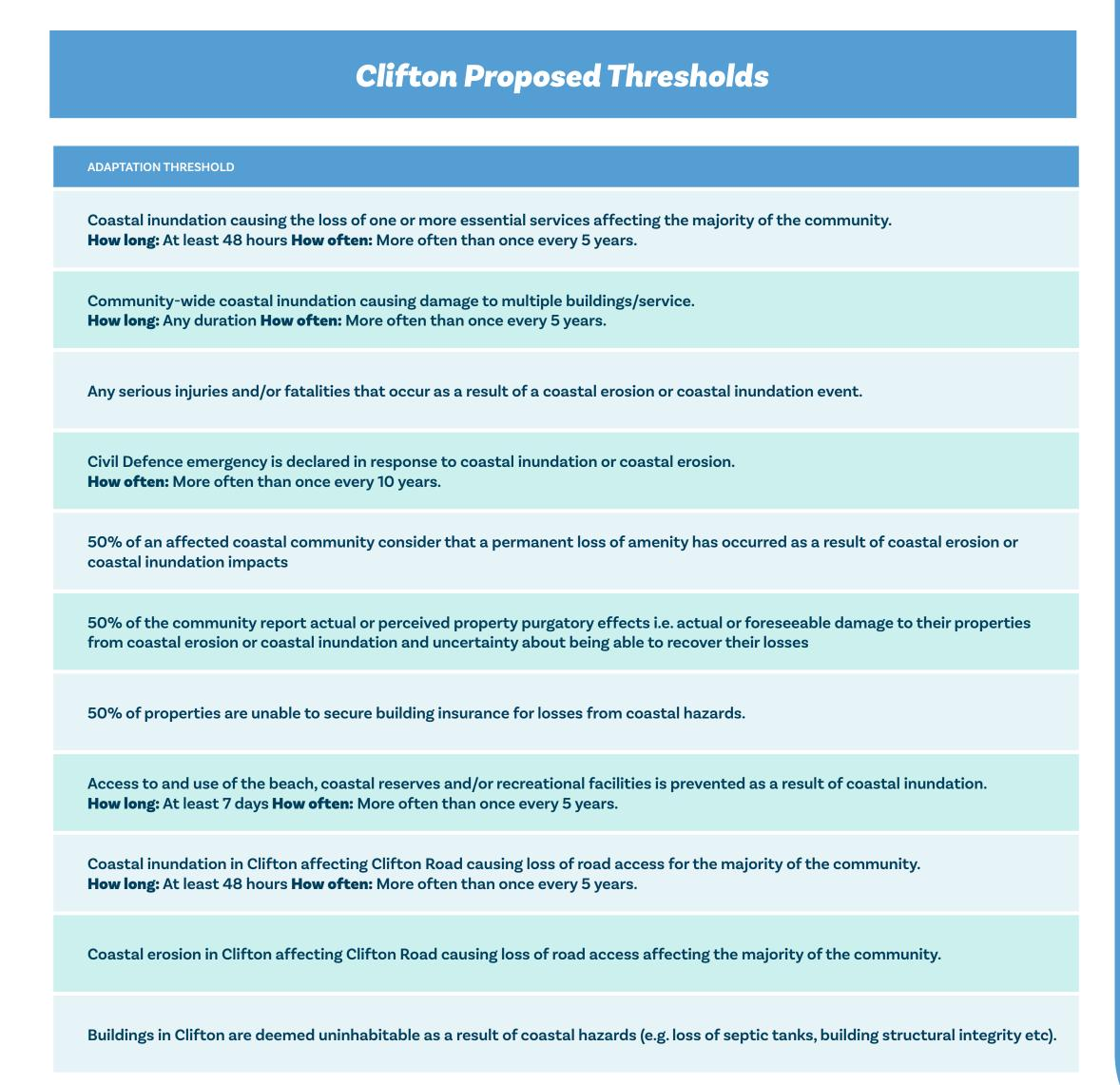




# **Current situation**

- Rock revetment has been installed and is so far proving effective at protecting the road
- Camping areas and the boat ramp are currently at risk. There are wider community implications if these facilities are lost.

## Thresholds



# Pathways

The pathways assessed for each unit were confirmed following an extensive options development/ assessment process and used the principles of Dynamic Adaptive Planning Pathways ("DAPP").

The preferred pathway was selected by Community Panel members following assessment of criteria including how effective the option is at managing hazards and risks and the impact of the option on cultural, social and economic considerations and its impact on the natural environment.

#### The pathways for Clifton include:

- Stopbanks may be required in the future to prevent outflanking (erosion of land where the seawall ends).
- The ultimate length of the revetment (rocks or concrete units) is subject to detailed design and economic analysis, consequently it may only cover part of the area.
- The rest of the area would be subject to natural processes.

### Rationale behind recommendation:

- Highest scoring pathway under Multi-Criteria
  Decision Analysis ("MCDA") undertaken by the Panel.
- Preferred pathway under economic analysis undertaken by an independent economist.
- Retains flexibility and ability to adapt when triggers are reached.
- The vote in favour of Pathway 5: 10 members in favour (full support).

# CLIFTON - PREFERRED PATHWAY

Short Term (0-20 years)  $\rightarrow$  Medium (20-50 years)  $\rightarrow$  Long term (50-100 years)

Status Quo → Seawall

Managed Retreat

